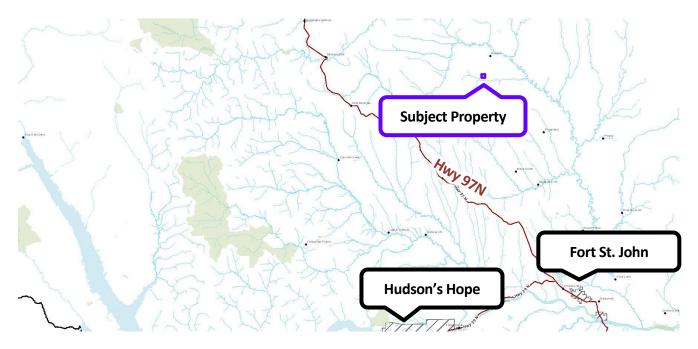
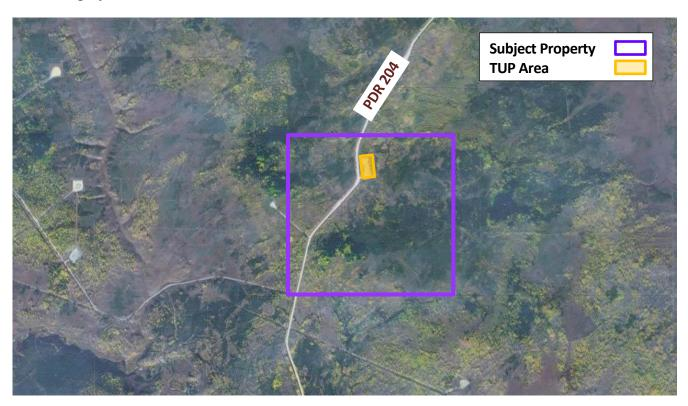
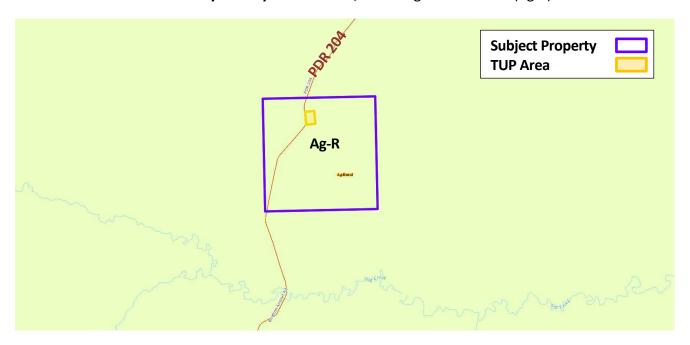
Location: Beatton River area



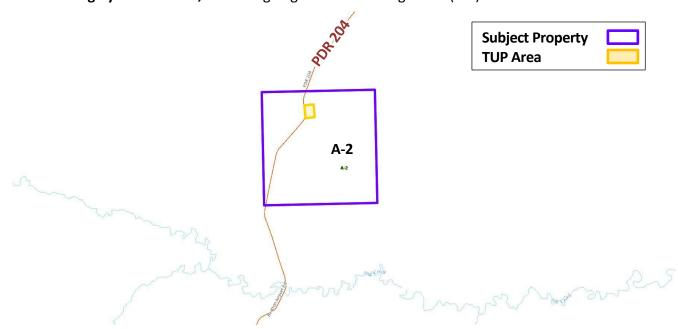
Aerial imagery



PRRD Rural Official Community Plan Bylaw No. 1940, 2011: Agriculture-Rural (Ag-R)



PRRD Zoning Bylaw No. 1000, 1996: Large Agricultural Holdings Zone (A-2)



Agricultural Land Reserve: Subject property is partially within, TUP Area is outside

